

India Meteorological Department (Ministry of Earth Sciences)

BULLETIN NO. 17 (BOB/03/2022)

TIME OF ISSUE: 2230 HOURS IST

DATED: 09.05.2022

FROM: INDIA METEOROLOGICAL DEPARTMENT (FAX NO. 24643965/24699216/24623220)

TO: CONTROL ROOM, NDM, MINISTRY OF HOME AFFAIRS (FAX.NO. 23093750) CONTROL ROOM NDMA (FAX.NO. 26701729) CABINET SECRETARIAT (FAX.NO.23012284, 23018638) PS TO HON'BLE MINISTER FOR S & T AND EARTH SCIENCES (FAX NO.23316745) SECRETARY, MOES (FAX NO. 24629777) H.Q. (INTEGRATED DEFENCE STAFF AND CDS) (FAX NO. 23005137/23005147) DIRECTOR GENERAL, DOORDARSHAN (23385843) DIRECTOR GENERAL, AIR (23421105, 23421219) PIB MOES (FAX NO. 23389042) UNI (FAX NO. 23355841) D.G. NATIONAL DISASTER RESPONSE FORCE (NDRF) (FAX NO. 26105912, 2436 3260) DIRECTOR, PUNCTUALITY, INDIAN RAILWAYS (FAX NO. 23388503) ADMINISTRATOR, ANDAMAN & NICOBAR ISLANDS (FAX NO. 03192-232656) CHIEF SECRETARY, TAMIL NADU (FAX NO 044-25672304) CHIEF SECRETARY, PUDUCHERRY (FAX NO 0413-2334145) CHIEF SECRETARY, ANDHRA PRADESH (FAX NO. 0863-2441029, 08645-246600) CHIEF SECRETARY, ODISHA (FAX NO. 0674-2536660) CHIEF SECRETARY, WEST BENGAL (FAX NO. 033-22144328)

Sub: Severe Cyclonic Storm 'ASANI' over Westcentral and adjoining Southwest Bay of Bengal

The **Severe Cyclonic Storm 'Asani' (pronounced as Asani)** over Westcentral and adjoining southwest Bay of Bengal moved west-northwestwards with a speed of 12 kmph during past 06 hours and lay centered at 2030 hours IST of today, the 09th May, over westcentral and adjoining southwest Bay of Bengal near latitude 14.6°N and longitude 84.6°E, 360 km southeast of Kakinada (Andhra Pradesh), 370 km southsoutheast of Visakhapatnam (Andhra Pradesh), 520 km south of Gopalpur (Odisha) and 590 km south-southwest of Puri (Odisha).

It is very likely to move nearly northwestwards till 10th May night and reach Westcentral Bay of Bengal off North Andhra Pradesh coast & adjoining Odisha coast. Thereafter, it is very likely to recurve north-northeastwards and move towards Northwest Bay of Bengal off North Andhra Pradesh and Odisha coasts. It is likely to weaken gradually into a Cyclonic Storm during next 24 hours.

Forecast track and intensity are given in the following table:

Date/Time(IST)	Position (Lat. ⁰N/ long. ⁰E)	Maximum sustained surface wind speed (Kmph)	Category of cyclonic disturbance
09.05.22/2030	14.6/84.6	100-110 gusting to 120	Severe Cyclonic Storm
09.05.22/2330	14.8/84.3	95-105 gusting to 115	Severe Cyclonic Storm
10.05.22/0530	15.1/84.0	90-100 gusting to 110	Severe Cyclonic Storm
10.05.22/1130	15.6/83.8	85-95 gusting to 105	Cyclonic Storm
10.05.22/1730	16.1/83.4	80-90 gusting to 100	Cyclonic Storm
11.05.22/0530	17.0/83.6	70-80 gusting to 90	Cyclonic Storm
11.05.22/1730	17.7/84.0	60-70 gusting to 80	Cyclonic Storm
12.05.22/0530	18.3/84.6	50-60 gusting to 70	Deep Depression
12.05.22/1730	19.0/85.6	40-50 gusting to 60	Depression

<u>Warnings:</u>

(i) Rainfall (warning graphics enclosed)

9th May: Light to moderate rainfall at a few places with **heavy rainfall** at isolated places is very likely over coastal Andhra Pradesh.

10th May: Light to moderate rainfall at a few places with **heavy to very heavy rainfall** at isolated places is likely over coastal Andhra Pradesh and **heavy rainfall** at isolated places is likely over coastal Odisha from 10th evening.

11th May: Light to moderate rainfall at a few places with **heavy to very heavy rainfall** at isolated places is likely over north coastal Andhra Pradesh and **heavy rainfall** at isolated places is likely over coastal Odisha & adjoining coastal West Bengal.

12th May: Light to moderate rainfall likely at a few places with **heavy rainfall** at isolated places is likely over coastal areas of Odisha and West Bengal.

(ii) Wind warning

- 9th May: Gale wind, speed reaching 100-110 kmph gusting to 120 kmph will prevail over Westcentral and adjoining Southwest Bay of Bengal.
- 10th May: Gale wind speed reaching 90-100 kmph gusting to 110 kmph is likely to prevail around the system center over Westcentral Bay of Bengal in the morning. It would gradually decrease becoming 80-90 kmph gusting to 100 kmph over Westcentral and adjoining Northwest Bay of Bengal from evening. Squally wind speed reaching 40-50 kmph gusting to 60 kmph is likely along and off north Andhra Pradesh coast.
- 11th May: Gale wind speed reaching 70-80 kmph gusting to 90 kmph is likely to prevail over Westcentral and adjoining northwest Bay of Bengal from morning. It would gradually decrease becoming 60-70 kmph gusting to 80 kmph over northwest and adjoining Westcentral Bay of Bengal from evening. Squally wind speed reaching 40-50 kmph gusting to 60 kmph is likely along and off north Andhra Pradesh and Odisha coasts.
- 12th May: Squally wind speed reaching 50-60 kmph gusting to 70 kmph is likely to prevail over northwest Bay of Bengal and it would gradually decrease becoming 40-50 kmph gusting to 60 kmph from noon. Squally wind speed reaching 40-50 kmph gusting to 60 kmph is likely along and off Odisha and West Bengal coasts.

(iii) Sea condition

- **9th May:** Very High Sea condition is likely to prevail over Westcentral and adjoining South Bay of Bengal.
- **10th May:** Sea condition is likely to be Very High over Westcentral Bay of Bengal and becoming high from afternoon.

- 11th May: Sea condition is likely to become high over Northwest and adjoining Westcentral Bay of Bengal.
- 12th May: Sea condition is likely to become very rough to rough over Northwest Bay of Bengal and improve thereafter.

(iv) Fishermen Warning (Graphics enclosed)

- Total suspension of fishing operations over westcentral Bay of Bengal during 9th to 11th and over northwest Bay of Bengal 10 to 12th May.
- Fishermen are advised not to venture into Westcentral and adjoining South Bay of Bengal on 9th May, into westcentral Bay of Bengal on 9th to11th and into Northwest Bay of Bengal during 10th to 12th May.
- Fishermen out at sea are advised to return to coast.

(v) Advisory for offshore activities:

• Regulate offshore operations till 12th May.

The system is under continuous surveillance and the next bulletin will be issued at 0230 hours IST of tomorrow, the 10th May, 2022.


(Shibin Balakrishnan) Scientist-C, RSMC, New Delhi

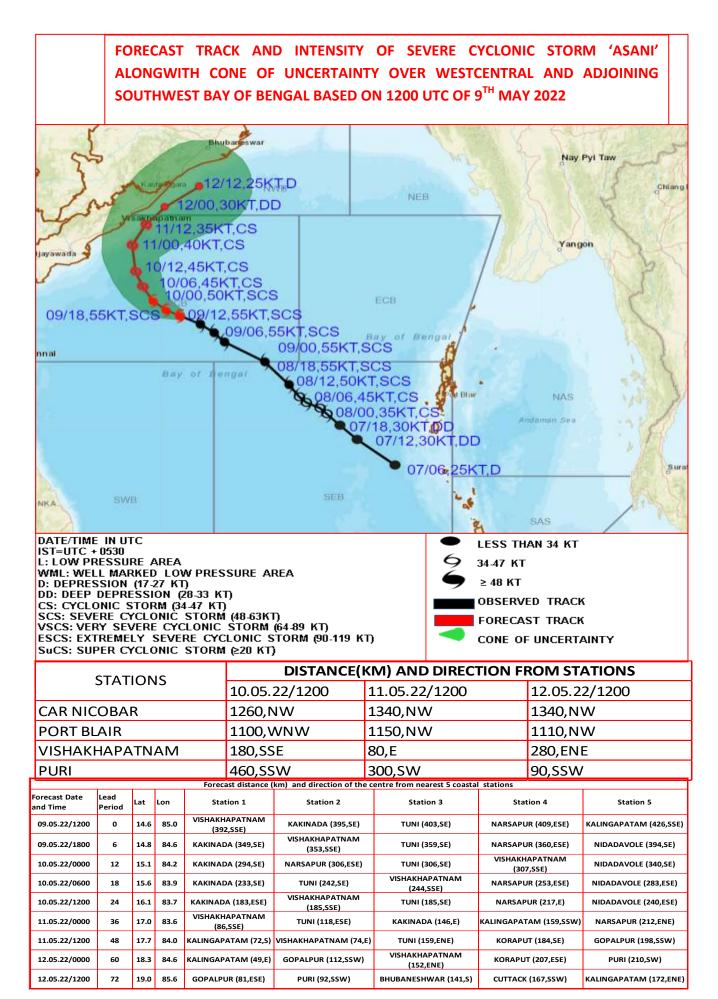
Copy to: ACWC Kolkata/ ACWC Chennai/ CWC Bhubaneswarr/CWC Vishakhapatnam/MO Port Blair

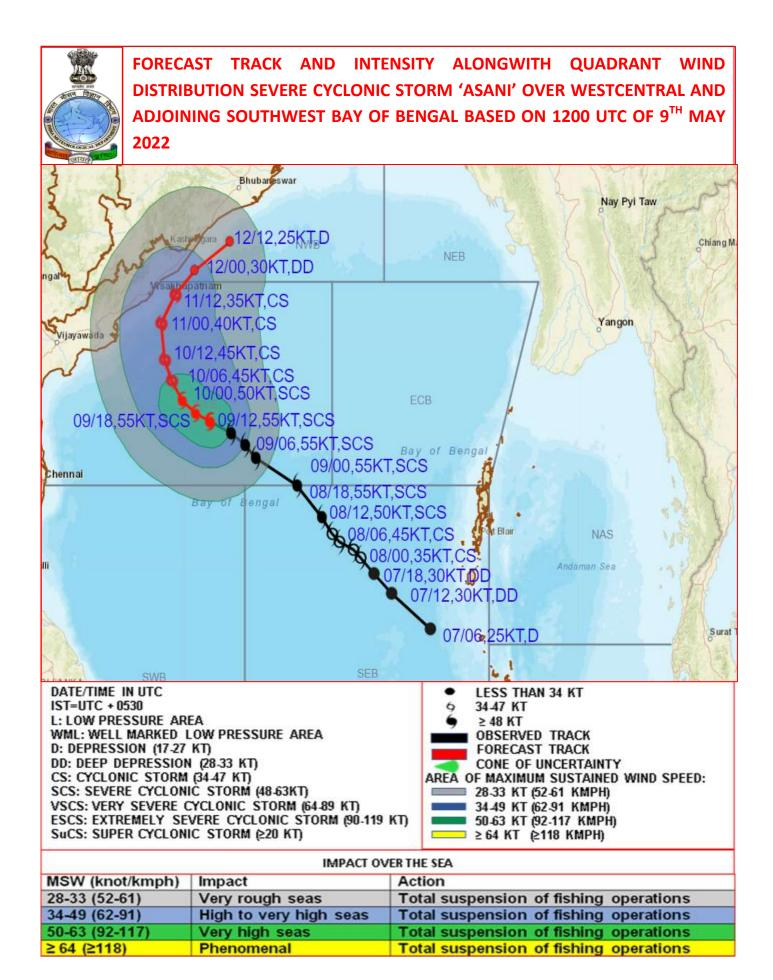
LEGEND: Heavy Rainfall: 64.5 to 115.5mm, Very Heavy Rainfall: 115.6 to 204.4mm Most Places: more than 76% of total stations, Isolated Places: Less than 25% of total

SAT : INSAT-3D IMG IMG_TIR1_TEMP 10.8 um L1C Mercator

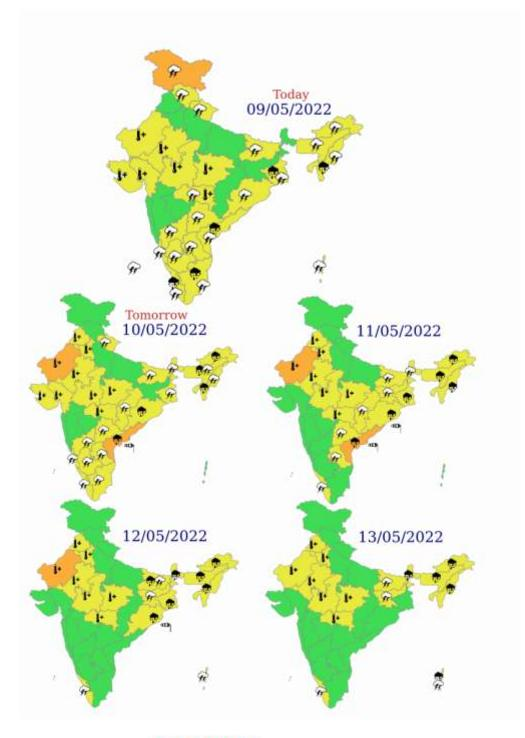
09-05-2022/(1600 to 1626) GMT 09-05-2022/(2130 to 2156) IST







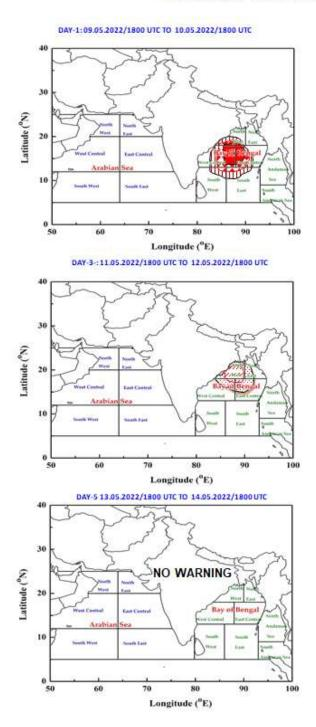
Heavy rainfall warning Graphics



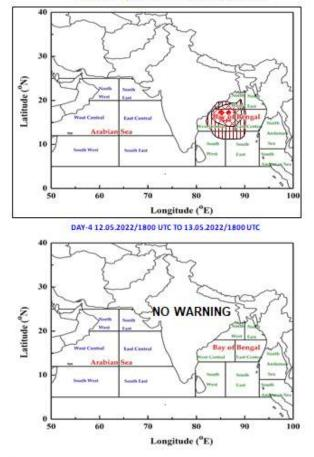


FISHERMAN WARNING GRAPHICS

INDIA METEOROLOGICAL DEPARTMENT FISHERMAN WARNING FOR BAY OF BENGAL AND ARABIAN SEA



DAY-2:10.05.2022/1800 UTC TO 11.05.2022/1800 UTC



AREA UNDER FISHERMEN WARNING

- 40-50 KMPH GUSTING TO 60 KMPH (SQUALLY WEATHER)
- 45-55 KMPH GUSTING TO 65 KMPH
- 50-60 KMPH GUSTING TO 70 KMPH
- 60-70 KMPH GUSTING TO 80 KMPH
- 70-80 KMPH GUSTING TO 90 KMPH
- 75-85 KMPH GUSTING TO 95 KMPH
 - 90-100 KMPH GUSTING TO 110 KMPH